


CASE: CDP 2014-0035 OWNER: YAZELL, Robert & Pamela APN: 132-072-09 APLCT: ADDRESS: 43750 Alta Mesa Rd., MA

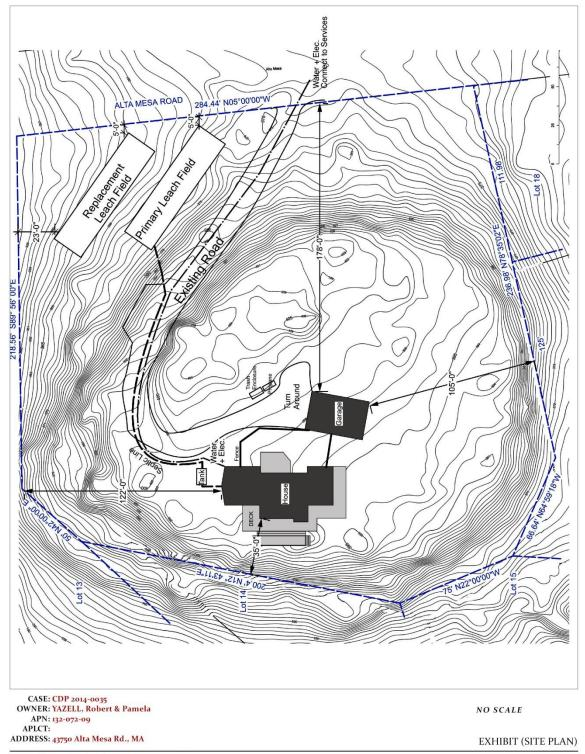
NO SCALE

GOOGLE EARTH IMAGERY IMAGERY DATE: 8-17-2013

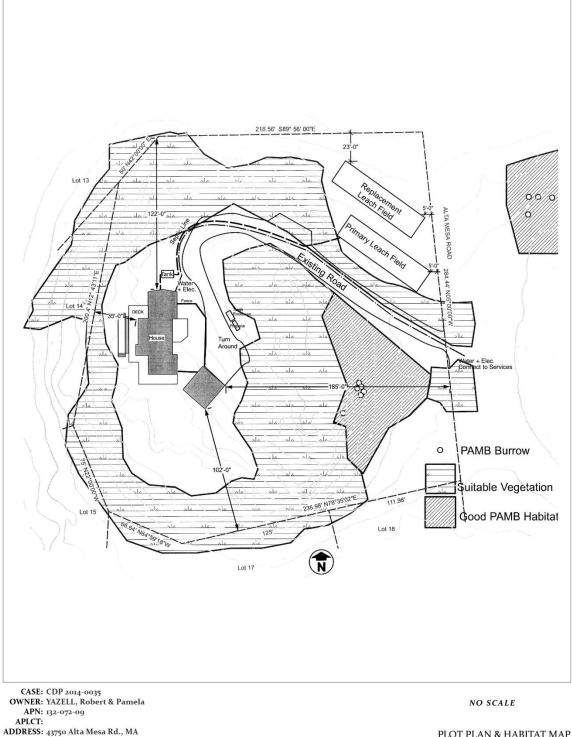
Map produced by the Mendocino County Planning & Building Services, January, 2015 All spatial data is approximate. Map provided without warranty of any kind.



Map produced by the Mendocino County Planning & Building Services, January, 2015 All spatial data is approximate. Map provided without warranty of any kind.

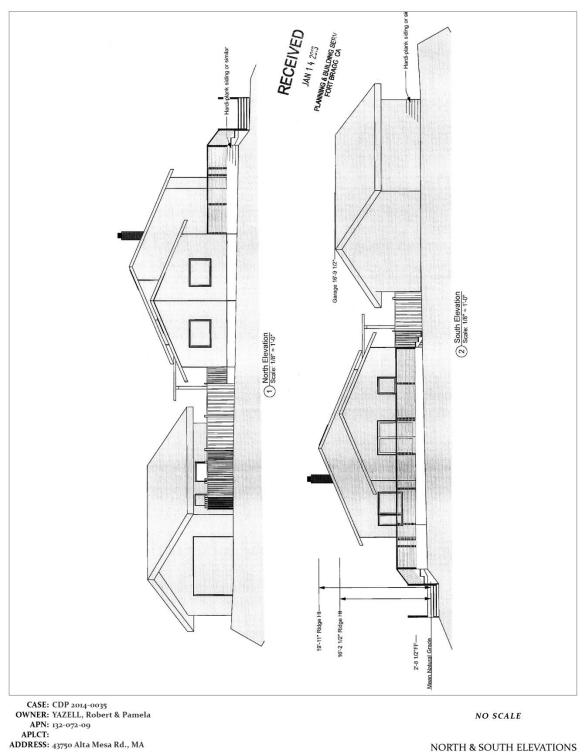


Map produced by the Mendocino County Planning & Building Services, January, 2015 All spatial data is approximate. Map provided without warranty of any kind.



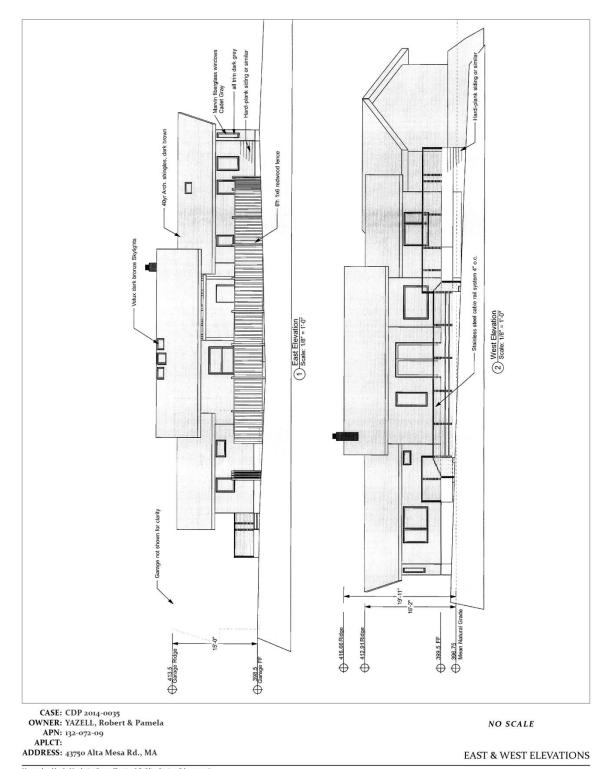
Map produced by the Mendocino County Planning & Building Services, February, 2016 All spatial data is approximate. Map provided without warranty of any kind.

PLOT PLAN & HABITAT MAP

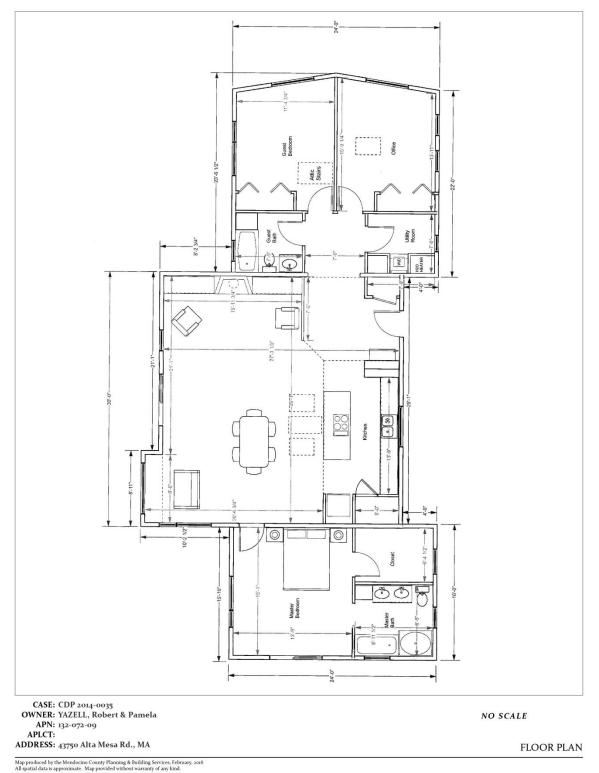


NORTH & SOUTH ELEVATIONS

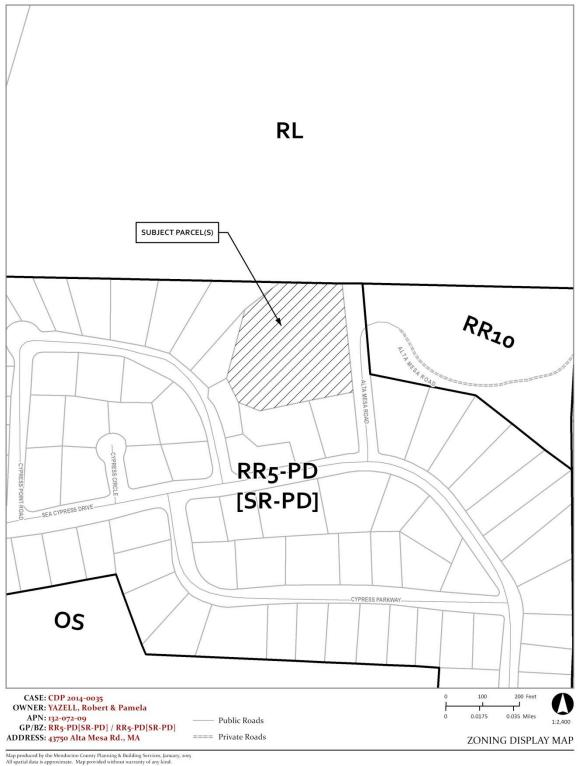
Map produced by the Mendocino County Planning & Building Services, February, 2016 All spatial data is approximate. Map provided without warranty of any kind.

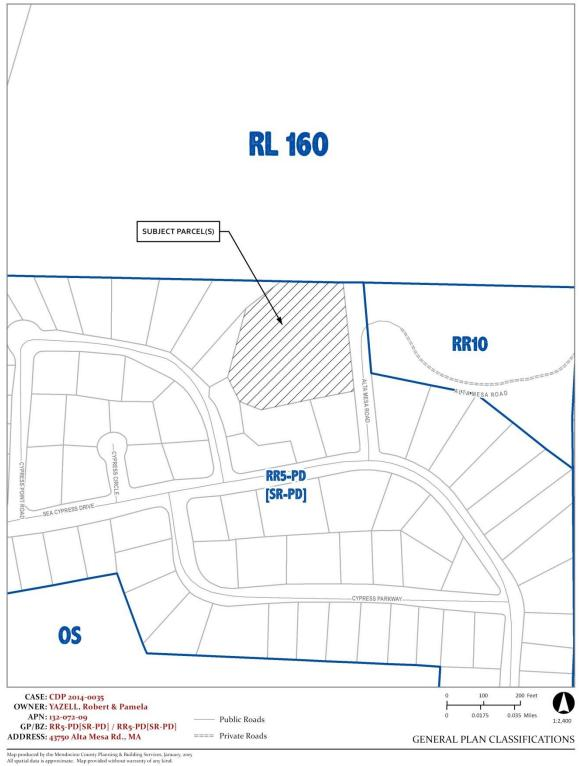


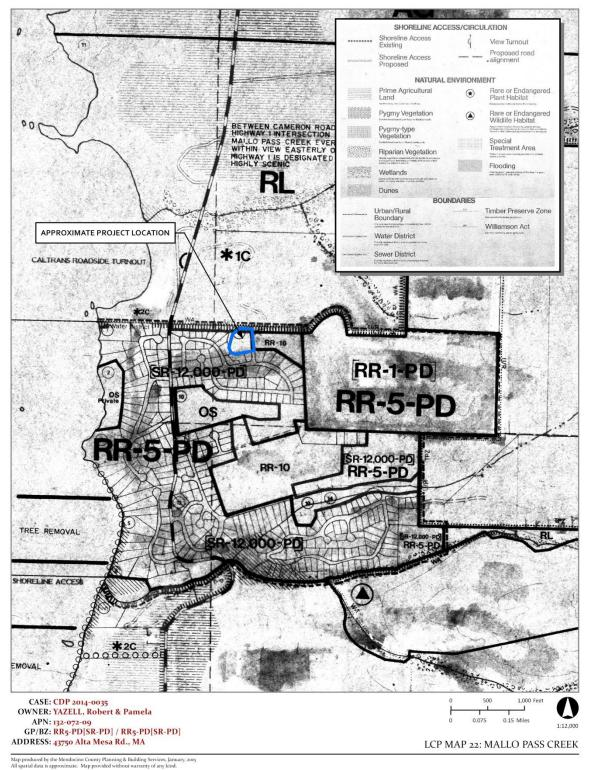
Map produced by the Mendocino County Planning & Building Services, February, 2016 All spatial data is approximate. Map provided without warranty of any kind.

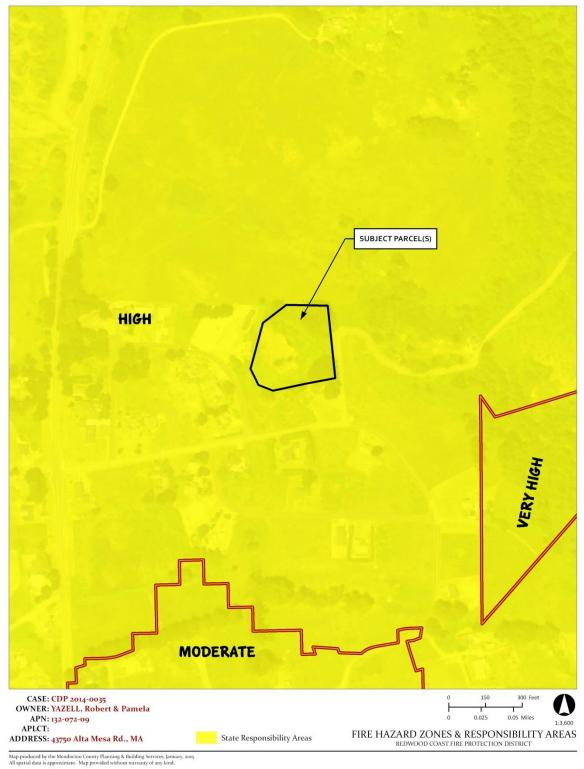














## ATTACHMENT O

